# Kiryandongo District Profile

## Location

Western part of Uganda with its headquarters 232.1 km from Kampala by road.

Neighbours; North – Nwoya; East – Apac; North East – Oyam; West – Masindi; South - Masindi

Page | 1

## **Population**

2014 population census (Total 266,197)

Male: 132,822 Female: 133,375

*Ubos projections*2020: 313,8002021: 322,300

Major Economic Activity: Agriculture

# Unemployment

5,021 youths aged 18-30 years who were neither working nor in school by 2014

# Youth Livelihood Programme (from Auditor General's Report 2019)

- Funding gap of 29.7%
- Low recovery of loans: from the financial year 2014/2015 to date, the district had recovered only UGX. 136,481,800 out of the expected total amount due (Interest Exclusive) of UGX. 517,672,726, leaving an outstanding balance of UGX. 376,717,872.
- Sampled groups had not kept basic financial records.

## Education (UBOS Census Report of 2014)

- Number of persons aged 6-15 years not attending school is 12,215
- Persons aged 15 years and above whose highest level of education is below S.4 was 76,107 (86.7%)
- 47,136 persons aged 18 years and above who are illiterate

# Health (UBOS Census Report of 2014)

- 22.8% households were found to be 5 km or more to the nearest health facility
- Only 5.4% households had access to piped water
- 7,230 households were without any toilet facility
- 51,477 (98.7%) households were not living in decent dwellings.

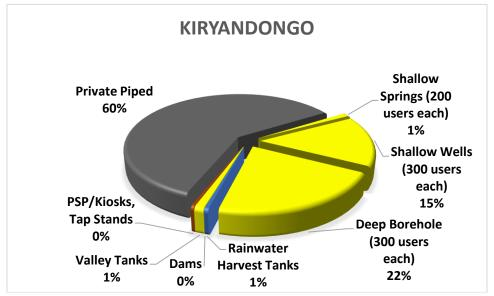
# Access to Energy for Lighting (UBOS)

Tadooba: 56.1% Paraffin Lantern: 15.3% Electricity: 12.5%


# Kiryandongo District Profile

## Access to Water

Population: 314,776 Population served: 221,405 Not served: 93,371



Pie chart generated from Access to Safe Water (from MWE Database) accessed 15.10.20



**Boreholes (from AG 2019):** Contract awarded for 4 boreholes on 28<sup>th</sup> November 2018worth UGX. 105,612,360. Start date: 25<sup>th</sup> November 2018 Expected completion 30<sup>th</sup> June 2019.

- Only two out of the four contracted bore holes were successfully installed
- The un-implemented outputs included the dry well drilled at Kente West in Kimogoro Village and another one which was not drilled in Kaduku.

Page | 2

# Kiryandongo District Profile

## Administration

# **Budget Performance: Revenue**

- Central Government transfers: 98% of budget received
- Tax revenue: 69.2% collected
- Non-tax revenue: 72.1% received
- Transfers from other government entities: 78.9%
- Grants (incl. donor funds): 480% received.

# Environmental Protection (source: Kiryandongo District Hazard, Risk and Vulnerability Profile)

# LAND GRABS

#### Kitwara Parish

Residents lost access to land and water sources to foreign investors.

(Source: www.grain.org)

# **Forests**

 The Central Forest Reserve is now occupied and leases being granted. Over 60% of forest cover lost charcoal producers and commercial farming.

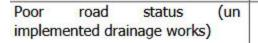
#### Wetlands

- Endangered by reclamation & conversion for agriculture especially sugar cane growing
  Other Hazards include:
  - Rampant malaria, Floods, Drought, Hailstorms, Soil Erosion.
  - Poverty limits the capacity of the population to adapt to environmental stressors.

# Road Maintenance (from AG 2019)

Delayed completion of Karuma –Okwece Road: Only10Km out of the planned 16Km had been worked on.







Stock piles of murram along the road

Page | 3